

India Meteorological Department (Ministry of Earth Sciences)

HOURLY UPDATE ON EXTREMELY SEVERE CYCLONIC STORM '**TAUKTAE**' OVER EASTCENTRAL ARABIAN SEA

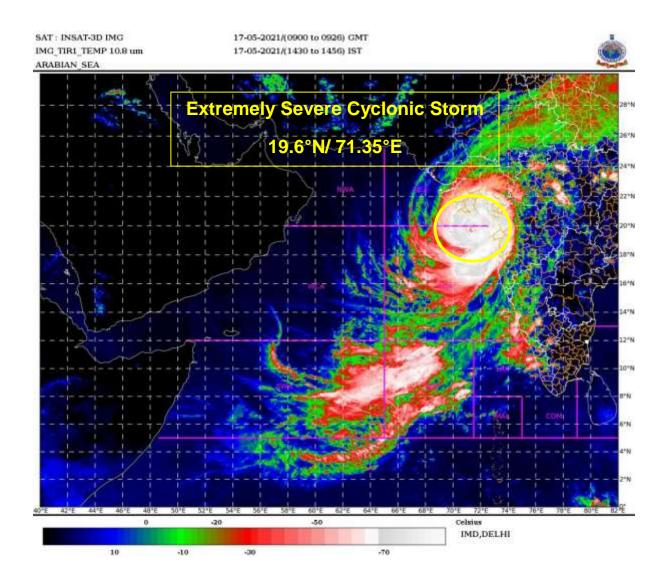
BULLETIN NO. 05

DATE: 17-05-2021

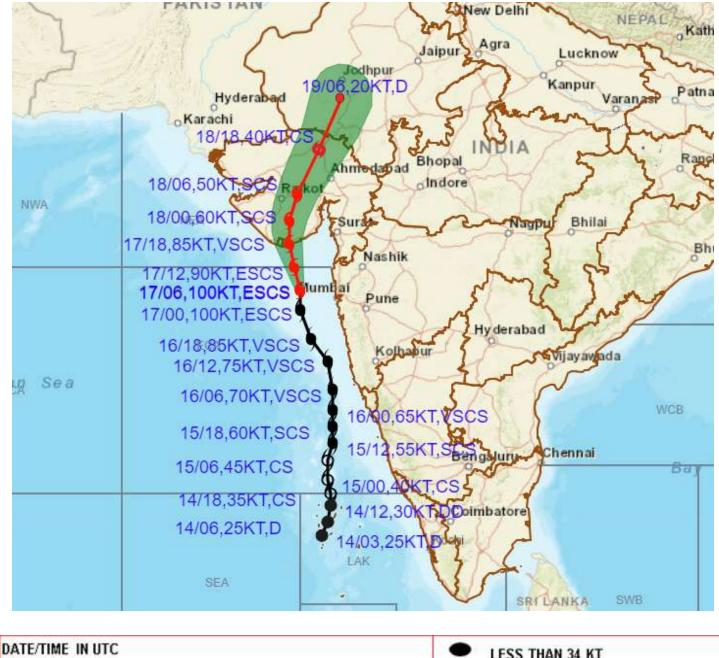
TIME OF ISSUE: 1550 hrs IST

DATE/TIME (IST) OF	Based on 17-05-2021 (1430 HRS IST)
OBSERVATION	
LOCATION	THE EXTREMELY SEVERE CYCLONIC STORM 'TAUKTAE' LAY
LATITUDE/LONGITUDE	CENTRED AT 1430 HRS IST OF TODAY, THE 17TH MAY 2021,
	NEAR LAT.19.6°N AND LONG. 71.35°E ABOUT
	165 KM WEST-NORTHWEST OF MUMBAI
	(MAHARASHTRA),
	130 SOUTH-SOUTHEAST OF DIU
CURRENT INTENSITY	175-185 KMPH GUSTING TO 205 KMPH
NEAR CENTRE	
PAST MOVEMENT	EXTREMELY SEVERE CYCLONIC STORM 'TAUKTAE' MOVED
	NEARLY NORTHWARDS WITH A SPEED OF 15 KMPH DURING
	PAST 06 HOURS
FORECAST MOVEMENT,	IT IS LIKELY TO MOVE NORTH-NORTHWESTWARDS AND
INTENSITY AND	CROSS GUJARAT COAST BETWEEN PORBANDAR & MAHUVA
LANDFALL	(BHAHVNAGAR DISTRICT) EAST OF DIU DURING THE NIGHT
	2000- 2300 IST) OF 17 TH MAY WITH MAXIMUM SUSTAINED
	WIND SPEED OF 155-165 KMPH GUSTING TO 185 KMPH.
	LIGHT TO MODERATE RAINFALL AT MOST PLACES WITH
FORECAST RAINFALL	HEAVY TO VERY HEAVY FALLS AT A FEW PLACES AND
	EXTREMELY HEAVY FALLS AT ISOLATED PLACES VERY LIKELY
	OVER SAURASHTRA, DIU AND ADJOINING GUJARAT REGION
	ON 17 TH & HEAVY TO VERY HEAVY FALLS AT A FEW PLACES
	OVER GUJARAT REGION AND HEAVY TO VERY HEAVY FALLS
	AT ISOLATED PLACES OVER SAURASHTRA ON 18 TH MAY.
	ISOLATED HEAVY TO VERY HEAVY RAINFALL ALSO LIKELY
	OVER KUTCH DURING THE SAME PERIOD.
FORECAST WIND SPEED	GALE WIND SPEED REACHING 70-80 KMPH GUSTING TO 90
(KMPH)	KMPH IS PREVAILING ALONG AND OFF SOUTH GUJARAT &
	DAMAN AND DIU COASTS. IT IS LIKELY TO INCREASE
	BECOMING GALE WINDS SPEED REACHING 155-165 KMPH
	GUSTING TO 185 KMPH ALONG & OFF GUJARAT COAST
	(AMRELI, BHAVNAGAR) JUNAGARH, GIR SOMNATH AND 120 -
	140 KMPH GUSTING TO 165 KMPH OVER BHARUCH, ANAND,

FORECAST STORM SURGE	SOUTH AHMEDABAD, BOTAD, 90 -100 KMPH GUSTING TO 120 KMPH OVER DEVBHOOMI DWARKA, JAMNAGAR, PORBANDAR, RAJKOT, MORBI, KHEDA DISTRICTS OF GUJARAT FROM TODAY EVENING TILL 18 TH EARLY MORNING. GALE WINDS SPEED REACHING 80-90 KMPH GUSTING TO 100 KMPH LIKELY TO PREVAIL ALONG & OFF DADRA, NAGAR HAVELI, DAMAN, VALSAD, NAVSARI, SURAT, SURENDRANAGAR, DISTRICTS FROM 17 TH EVENING TILL 18 TH MORNING. TIDAL WAVE ABOVE ASTRONOMICAL TIDE IS LIKELY TO INUNDATE COASTAL AREAS AS PER DETAILS BELOW: ABOUT 3 - 4 METER (M) OVER ANAND & AMRELI, GIR SOMNATH, DIU, BHAVNAGAR , 2-3 M OVER BHARUCH, SOUTHERN PARTS OF AHMEDABAD, 1-2 M OVER SURAT, NAVSARI, VALSAD, AND 0.5 – 1M OVER THE REMAINING COASTAL DISTRICTS OF GUJARAT DURING THE TIME OF LANDFALL.
REALISED WEATHER (1) COASTAL MAHARASHTRA	HEAVY TO VERY HEAVY RAINFALL IS CONTINUING OVER NORTH KONKAN INCLUDING MUMBAI. IT WILL CONTINUE FOR NEXT 12 HRS, RAINFALL REPORTED DURING 0830 TO 1430 HOURS IST OF TODAY: MUMBAI (COLABA): 15.0 CM AND SANTACRUZ: 14.0 CM WIND REPORTED: (1) MUMBAI (COLABA): 94 KMPH (SOUTHWESTERLY) AT 1200 HOURS IST AND 68 KMPH (SOUTH-SOUTHWESTERLY) AT 1300 HOURS IST OF TODAY



OBSERVED AND FORECAST TRACK ALONGWITH CONE OF UNCERTAINTY OF EXTREMELY SEVERE CYCLONIC STORM "TAUKTAE" OVER EASTCENTRAL ARABIAN SEA BASED ON 0600 UTC OF 17TH MAY, 2021



IST=UTC + 0530 L: LOW PRESSURE AREA WML: WELL MARKED LOW PRESSURE AREA D: DEPRESSION (17-27 KT) DD: DEEP DEPRESSION (28-33 KT) CS: CYCLONIC STORM (34-47 KT) SCS: SEVERE CYCLONIC STORM (48-63KT) VSCS: VERY SEVERE CYCLONIC STORM (64-89 KT) ESCS: EXTREMELY SEVERE CYCLONIC STORM (90-119 KT) SuCS: SUPER CYCLONIC STORM (≥ 120 KT)

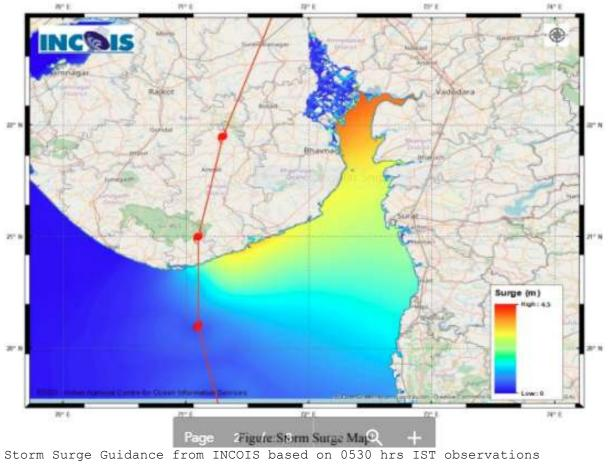


OBSERVED AND FORECAST TRACK ALONGWITH CONE OF UNCERTAINTY OF EXTREMELY SEVERE CYCLONIC STORM "TAUKTAE" OVER EASTCENTRAL ARABIAN SEA BASED ON 0600 UTC OF 17TH MAY, 2021

5	MART C	Jaipur Agra Lucknov
man	Hyderabad	19/06,20KT,D Kanpur V
at	18/18,40KT,CS	Ahmedanad Bhopal
NWA	18/06,50KTSCS	Indore
		18 85h T, VSCS Nashik
15	17/12,90KT,ESCS 17/06,100KT,ESCS	milar mas for
18	17/00,100KT,ESCS	Pune of Com
	16/18,85KT,VSCS	Hyderabad Kolhabur 16/12/75KT,VSCS
abwag Sea	16/06,70KT,VSCS	5 16/60,65KT,VSCS
	15/18,60KT,SCS	15/12,55KT,SCBengalum Chennai
	15/06,45KT,CS	15/00,40KT,CS
	14/18,35KT,CS	14/12,30 T.D.C. oimbatore
	14/06,25KT,D	14/03,25KT, 0Ko au
WA	SEA	VI/T X

DATE/TIME IN UTC IST=UTC + 0530 L: LOW PRESSURE AREA WML: WELL MARKED LOW PRESSURE AREA D: DEPRESSION (17-27 KT) DD: DEEP DEPRESSION (28-33 KT) CS: CYCLONIC STORM (34-47 KT) SCS: SEVERE CYCLONIC STORM (48-63KT) VSCS: VERY SEVERE CYCLONIC STORM (64-89 KT) ESCS: EXTREMELY SEVERE CYCLONIC STORM (90-119 KT)	 LESS THAN 34 KT 34.47 KT ≥ 48 KT OBSERVED TRACK FORECAST TRACK CONE OF UNCERTAINTY AREA OF MAXIMUM SUSTAINED WIND SPEED: 28.33 KT (52.61 KMPH) 34.49 KT (62.91 KMPH) 50.63 KT (92.117 KMPH)
SuCS: SUPER CYCLONIC STORM (20-119 KI)	50-63 KT (92-117 KMPH) ≥ 64 KT (≥118 KMPH)

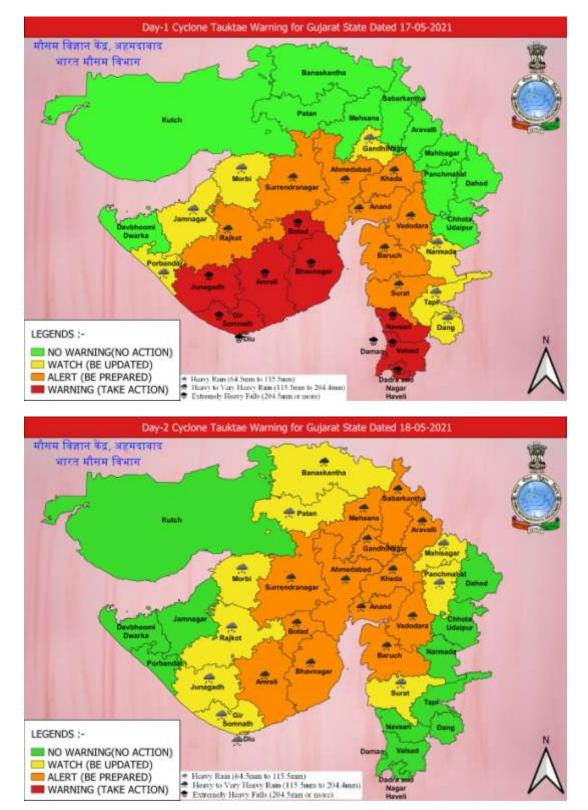
IMPACT OVER THE SEA				
MSW (knot/kmph)	Impact	Action		
28-33 (52-61)	Very rough seas	Total suspension of fishing operations		
34-49 (62-91)	High to very high seas	Total suspension of fishing operations		
50-63 (92-117)	Very high seas	Total suspension of fishing operations		
≥ 64 (≥118)	Phenomenal	Total suspension of fishing operations		



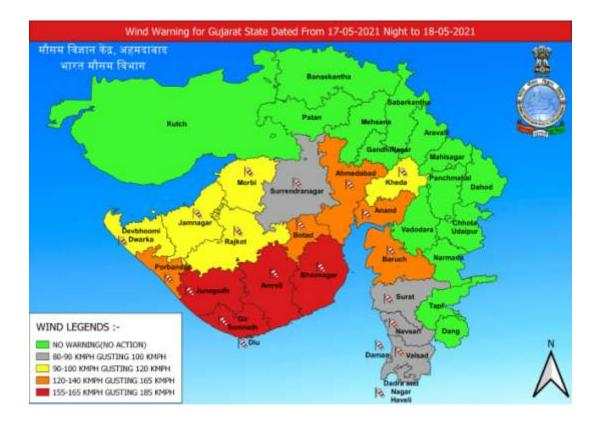
STORM SURGE HEIGHT INFORMATION:

Open with 👻

MANDAL/TALUK	DISTRICT	STATE / UNION TERRITORY	NEAREST PLACE OF HABITATION	STORM SURGE (m)	EXPECTED INUNDATION EXTENT (km)
Khambhat.	Anand	Gujarat	Mitli	3.0-4.5	Upto 9.15
Bhavnagar	Bhavnágar	Gujarat	Narbad	3.0-4.2	Upto 2.90
Rajula	Amreli	Gujarat	Patva	2.1-3.8	Upto 1.08
Mundra	Bhavnagar	Gujarat	Vadgam	3.5-3.7	Upto 1.36
Jafarahad	Amreli	Gujarat	Rohisa	1.9-3.5	Upto 0.23
Vagra	Bharuch	Gujarat	Harinagar	1.8-3.4	Upto 0.88
Mahuva	Bhavnagar	Gujarat	Gadhada	1.6-3.3	Upto 0.31
Talaja	Bhavnagar	Gujarat	Talaja	1.6-3.2	Upto 0.39
Bharuch	Bharuch	Gujarat	Kasvá	1.9-3	Upto 0.19
Hansot Mahal	Bharuch	Gujarat	Kantiyajal	1.7-3	Upto 4.41
Olpad	Surat.	Gujarat	Vansva	2.1-2.7	Upto 1.16
Una	Junagadh	Gujarat	Una	0.8-2.7	Upto 0.56
Hazira	Surat	Gujarat	Hajira Ina (ina)	1.8-2.6	Upto 1.33
Chorasi	Surat	Gujarat	Bhimpor	0.8-2.5	Upto 2.31
Navsari	Navsari	Gujarat	Borsi	1.5-2.4	Upto 0.64
Gandevi	Navsari	Gujarat	Mendhar	1.9-2.1	Upto 1.26
Valsad	Valsad	Gujarat	Malvan	1.6-2.1	Upto 0.51
Daman	Daman	Daman and Diu	Daman	1.4-1.8	Upto 0.12
Umargam	Valsad	Gujarat	Umargam	1.6-1.7	Upto 0.21
Dahanu	Palghar	Maharashtra	Narpad	0.7+1.5	Upto 1.05
Palghar	Palghar	Maharashtra	Akkarpatti	0.5-1.2	Upto 0.75
Diu	Diu	Daman and Diu	Diu	0.9-1.1	Upto 0.32
Vasai	Palghar	Maharashtra	Jalsar	0.6-1.1	Upto 1.13
Weda	Thane	Maharashtra	Juchandra	1.1-1.1	Upto 0.21
Borsad	Anand	Gujarat	Tithor	1.4-1.5	Upto 0.52
Alibag	Raigath	Maharashtra	Ranjankhar Davali	0.3-0.9	Upto 1.90
Bombay	Mumbai City	Maharashtra	Greater Bombay	0.7-0.9	Nil
Kodinar	Gir Somnath	Gujarat	Chhara	0.4-0.8	Upto 0.32
Panvel	Raigarh	Maharashtra	Gavhan	0.7-0.8	Upto 0.72
Uran	Raigath	Maharashtra	Jasai	0.7-0.8	Upto 2.40
Murud	Raigarh	Maharashtra	Borti	0.5-0.7	Upto 0.21
Dapoli	Ratnagin	Maharashtra	Tadachakond	0.4-0.5	Upto 0.11
Mandangarh	Ratnagiri	Maharashtra	Danda	0.4-0.5	Nil



Heavy rainfall Warning for Gujarat State for 17th and 18th May



Wind Warning for Gujarat State from 17th night to 18th May